

Proposed Lackareagh Wind Farm

EIAR Volume 2g Photomontage Booklet



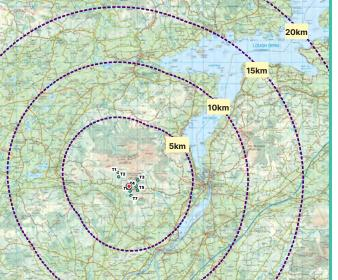
PRICHIAN ROOM ROOM

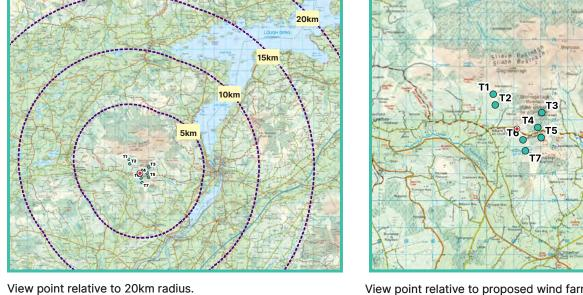
This page intentionally left blank

Photomontage 13B

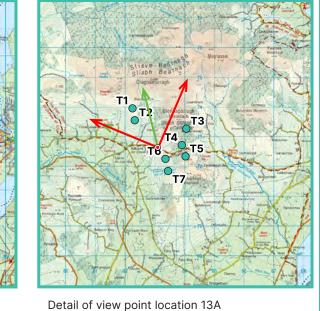
Four views A/B/C/D: from Killeagy/The Gap Road/East Clare Way, centre of the site, between the turbines. Located 360m north-west of proposed turbine T6. View 13A looking north-west: T1, T2. View 13B looking east: T3, T4, T5. View 13C looking south-east: T6, T7. View 13D looking south-west: into Glenomra Valley.

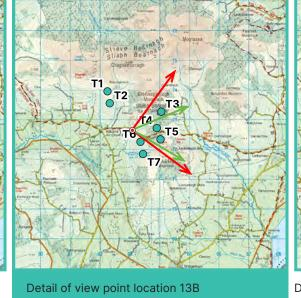
View point grid reference	E 563171 N 672615
Date of image taken	24.04.2024
Time of image taken	13:37
View point elevation	198m
Angle of Views	90° / 53.5°
View Direction (Image Centre)	79° / 93°
Horizontal extent of proposed turbines	270°
Distance to nearest proposed turbine	360m (T6)
Number of proposed turbines visible	3/7
Turbine Hub Height	105m
Turbine Tip Height	180m
Turbine Rotor Diameter	150m
Montage Type	Type 4 Photomontage / Photowire /Survey / Scale Verifiable
Camera & Lens	Canon 5D Mark III / Full Frame Sensor with a 50mm Lens
Tripod	Manfrotto 190X extended to approx 1.5m.
Guidance	Visual Representation of Development Proposals, Landscape Institute Technical Guidance Note 06/19, 2019
Map Licence	© Ordnance Survey Ireland. All rights reserved. Licence number CYAL502675















Map Legend

Area shown in 90° view

View Point 🔘

Proposed Lackareagh Turbine



Wireline Legend

Proposed Lackareagh Wind Farm Permitted Wind Farms Proposed Met Mast (35m)

Other Proposed Wind Farms


Existing Wind Farms

Key Image at 360° Viewpoint 13B - 90° View Extent

















Proposed Photomontage with Cumulative at 53.5°



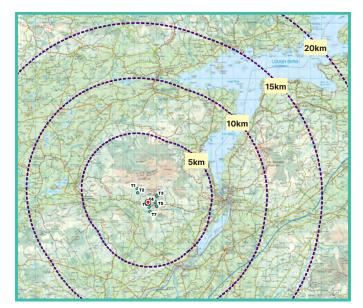
This page intentionally left blank

View 13C Killeagy/ East Clare Way

Photomontage 13C

Four views A/B/C/D: from Killeagy/The Gap Road/East Clare Way, centre of the site, between the turbines. Located 360m north-west of proposed turbine T6. View 13A looking north-west: T1, T2. View 13B looking east: T3, T4, T5. View 13C looking south-east: T6, T7. View 13D looking south-west: into Glenomra Valley.

,	,
View point grid reference	E 563171 N 672615
Date of image taken	24.04.2024
Time of image taken	13:37
View point elevation	198m
Angle of Views	90° / 53.5°
View Direction (Image Centre)	154°
Horizontal extent of proposed turbines	270°
Distance to nearest proposed turbine	360m (T6)
Number of proposed turbines visible	2/7
Turbine Hub Height	105m
Turbine Tip Height	180m
Turbine Rotor Diameter	150m
Montage Type	Type 4 Photomontage / Photowire /Survey / Scale Verifiable
Camera & Lens	Canon 5D Mark III / Full Frame Sensor with a 50mm Lens
Tripod	Manfrotto 190X extended to approx 1.5m.
Guidance	Visual Representation of Development Proposals, Landscape Institute Technical Guidance Note 06/19, 2019
Map Licence	© Ordnance Survey Ireland. All rights reserved. Licence number CYAL50267517



View point relative to 20km radius.



View point relative to proposed wind farm site.



Detail of view point location 13A

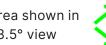


Detail of view point location 13B



Map Legend

Area shown in 90° view



View Point 🔘

Proposed Lackareagh Turbine



Wireline Legend

Proposed Lackareagh Wind Farm Permitted Wind Farms


Proposed Met Mast (35m)

Other Proposed Wind Farms

Existing Wind Farms

Key Image at 360°





Proposed Photomontage with Cumulative at 53.5°

